Appendix 1:

Natura 2000 Sites Maps

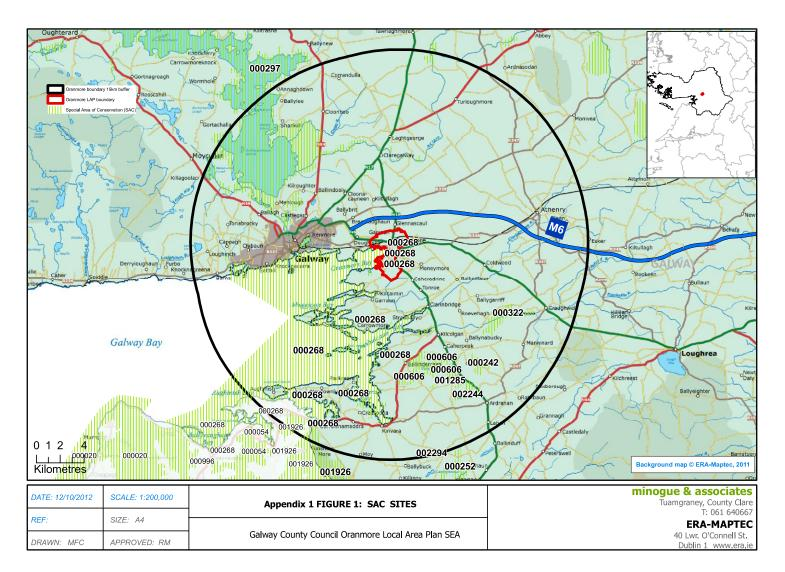


Figure 1: SAC's within 15km of the Plan Area

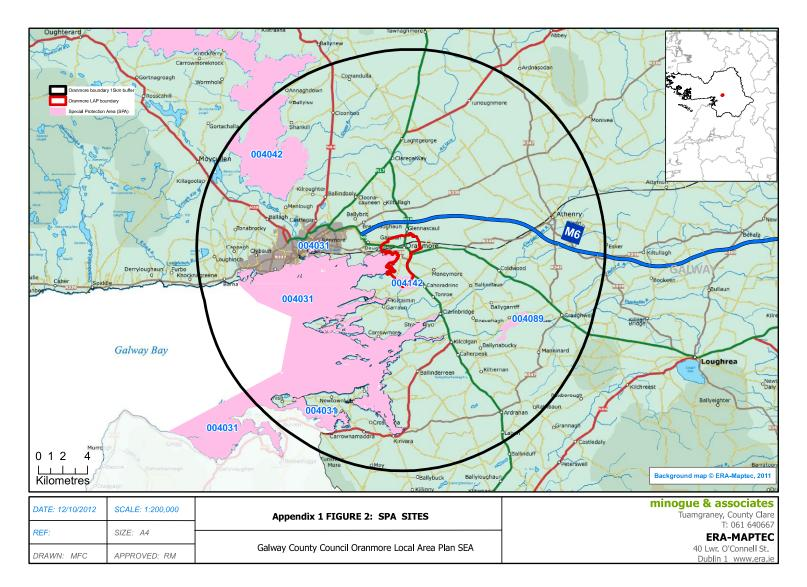


Figure 2: SPAs within 15km of the Plan Area

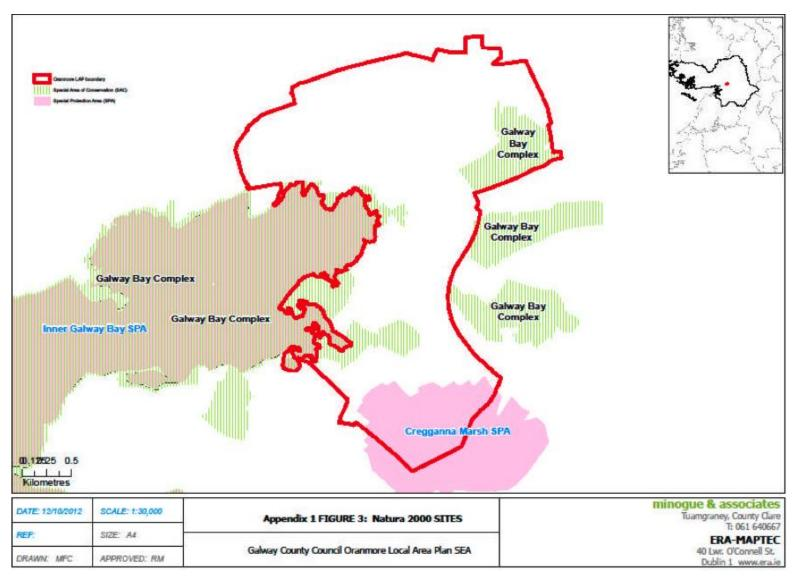


Figure 3: Natura 2000 Sites occurring within and immediately adjacent to the Plan Area